

INVESTMENT FLEX PROPERTY

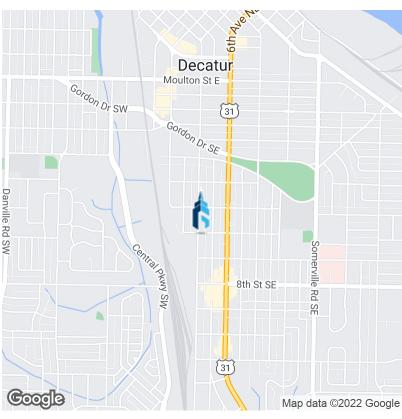
1002 4TH AVENUE SE, DECATUR, AL 35601



EXECUTIVE SUMMARY







OFFERING SUMMAR	Υ
Sale Price:	\$199,000
Building Size:	2,774 SF
Lot Size:	11,200 SF
Number of Units:	2
Price / SF:	\$71.74
Year Built:	1900
Zoning:	RD

PROPERTY OVERVIEW

This investment property features -/+ 2,774 square feet of income-producing space. Located on the corner of 4th Avenue SE and 6th Street SE, the property is adjacent to Hubbard and Drake. This flex property contains two suites that are currently occupied. Property can be easily divided into two leasable suites.

PROPERTY HIGHLIGHTS

- High Traffic Area
- Corner Lot
- 100% Occupancy

PROPERTY DETAILS




Sale Price	\$199,000
------------	-----------

LOCATION INFORMATION	ON
Street Address	1002 4th Avenue SE
County	Morgan
Signal Intersection	No
Road Type	Paved
Nearest Highway	US-31
Nearest Airport	Huntsville International Airport

BUILDING INFORMATION	
Occupancy %	100.0%
Tenancy	Multiple
Gross Leasable Area	2,774 SF
Condition	Good
Roof	Coated with elastomeric sealer in Sept 2022

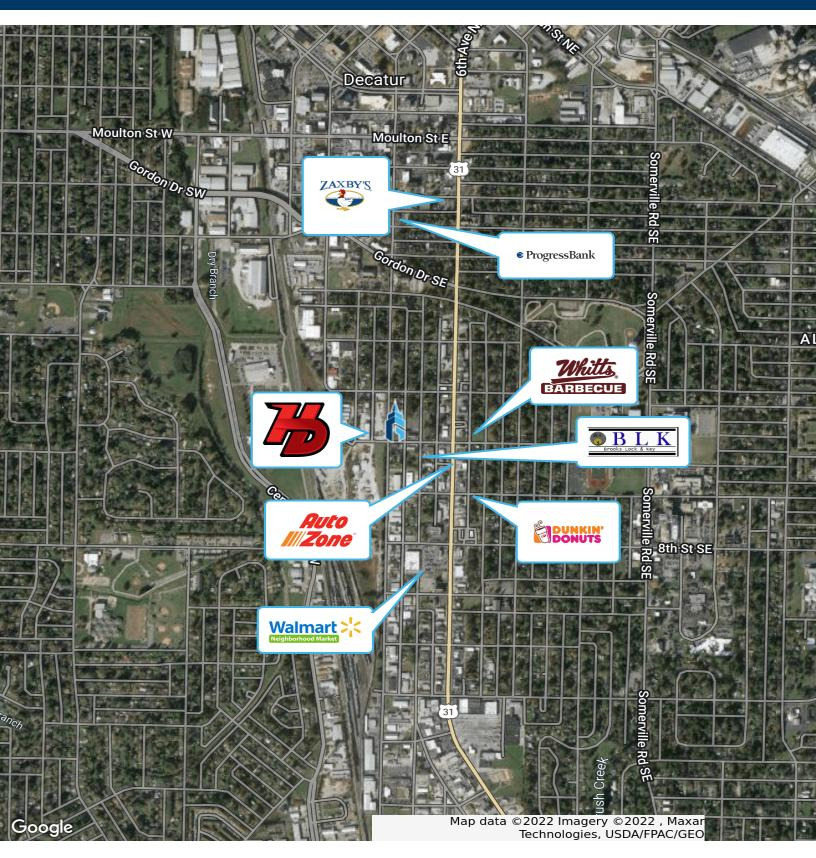
PROPERTY INFORMATION	
Property Subtype	Free Standing Building
Lot Frontage	80 ft
Lot Depth	140 ft
Corner Property	Yes
Traffic Count	5297
Traffic Count Street	4th Avenue SE
Traffic Count Frontage	80
Power	Yes

PARKING & TRANSPOR	RIATION
Parking Type	Surface
UTILITIES & AMENITIES	5
Central HVAC	Yes
HVAC	Separate HVAC units
Restrooms	2



LOCATION MAP

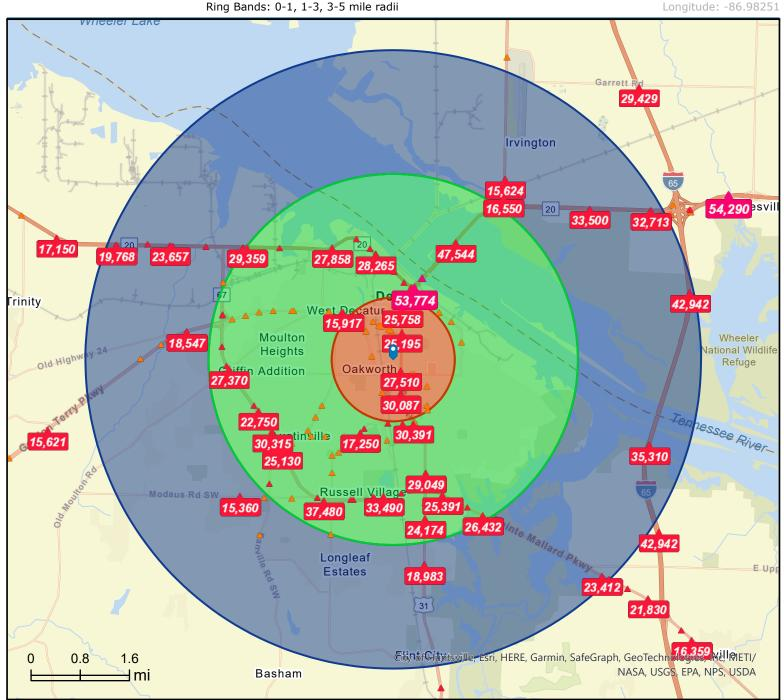






Traffic Count Map

1002 4th Ave SE, Decatur, Alabama, 35601 2 1002 4th Ave SE, Decatur, Alabama, 35601 Ring Bands: 0-1, 1-3, 3-5 mile radii Prepared by Esri Latitude: 34.59298





Average Daily Traffic Volume LUp to 6,000 vehicles per day

▲6,001 - 15,000

▲ 15,001 - 30,000

▲ 30,001 - 50,000

▲50,001 - 100,000

▲More than 100,000 per day

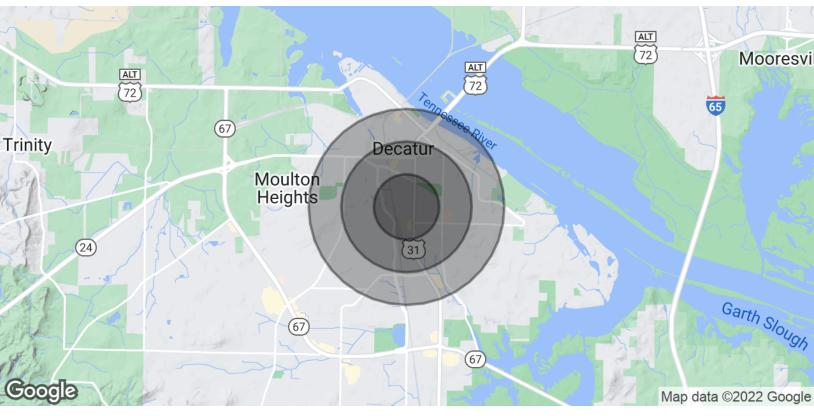


September 28, 2022

©2022 Esri Page 1 of 1

DEMOGRAPHICS MAP & REPORT





POPULATION	0.5 MILES	1 MILE	1.5 MILES
Total Population	1,697	8,197	14,862
Average Age	34.5	33.4	36.3
Average Age (Male)	32.8	33.1	35.8
Average Age (Female)	36.2	34.0	37.1

HOUSEHOLDS & INCOME	0.5 MILES	1 MILE	1.5 MILES
Total Households	644	3,250	6,504
# of Persons per HH	2.6	2.5	2.3
Average HH Income	\$45,844	\$46,345	\$45,747
Average House Value	\$94,429	\$98,510	\$103,499
* Demographic data derived from 2020 ACS - US Census			



1002 4th Ave SE, Decatur, Alabama, 35601 2 1002 4th Ave SE, Decatur, Alabama, 35601 Ring Band: 0 - 1 mile radius

Latitude: 34.59298 Longitude: -86.98251

Prepared by Esri

Summary		Census 201		Census 20		2022		
Population		8,40			595	8,677		
Households		2,99	94	3,0	034	3,068	3	
Families		1,93			-	1,930		
Average Household Size		2.0		2	2.56	2.56	5	
Owner Occupied Housing Units		1,78			-	1,936	5	
Renter Occupied Housing Units		1,2:	11		-	1,132	2	
Median Age		34	.4		-	36.0)	
Trends: 2022-2027 Annual Rate	•		Area			State		Na
Population			0.20%			0.21%		
Households			0.28%			0.28%		
Families			0.19%			0.22%		
Owner HHs			0.63%			0.47%		
Median Household Income			2.58%			3.18%		
						2022		
Households by Income				N	umber	Percent	Number	F
<\$15,000					412	13.4%	349	
\$15,000 - \$24,999					350	11.4%	298	
\$25,000 - \$34,999					360	11.7%	317	
\$35,000 - \$49,999					429	14.0%	324	
\$50,000 - \$74,999					686	22.4%	799	
\$75,000 - \$99,999					332	10.8%	399	
\$100,000 - \$149,999					355	11.6%	446	
\$150,000 - \$199,999					75	2.4%	104	
\$200,000+					69	2.2%	75	
Median Household Income				\$4	19,208		\$55,901	
Average Household Income				\$6	54,511		\$74,064	
Per Capita Income				\$2	23,413		\$26,970	
		Cen	sus 2010			2022		
Population by Age		Number	Percent	N	umber	Percent	Number	F
0 - 4		642	7.6%		578	6.7%	577	
5 - 9		582	6.9%		572	6.6%	575	
10 - 14		548	6.5%		553	6.4%	567	
15 - 19		567	6.7%		522	6.0%	547	
20 - 24		624	7.4%		599	6.9%	605	
25 - 34		1,317	15.7%		1,392	16.0%	1,312	
35 - 44		1,136	13.5%		1,257	14.5%	1,245	
45 - 54		1,140	13.6%		1,016	11.7%	1,082	
55 - 64		848	10.1%		944	10.9%	922	
65 - 74		515	6.1%		683	7.9%	719	
75 - 84		345	4.1%		371	4.3%	422	
85+		145	1.7%		191	2.2%	189	
	Cei	nsus 2010	Cer	sus 2020		2022		
Race and Ethnicity	Number	Percent	Number	Percent	Number	Percent	Number	F
White Alone	4,857	57.8%	4,174	48.6%	4,143	47.7%	3,996	
Black Alone	1,940	23.1%	1,930	22.5%	1,975	22.8%	2,024	
American Indian Alone	73	0.9%	75	0.9%	76	0.9%	82	
Asian Alone	34	0.4%	66	0.8%	70	0.8%	73	
Pacific Islander Alone	24	0.3%	12	0.1%	12		12	
Some Other Race Alone	1,215	14.5%	1,681	19.6%	1,719		1,832	
Two or More Races	265	3.2%	657	7.6%	683		743	

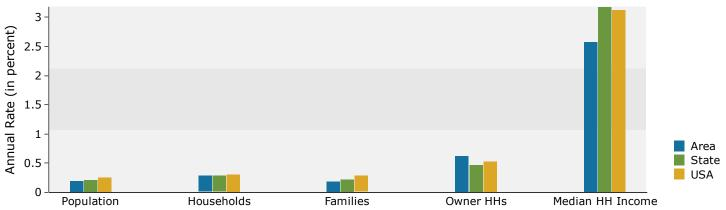
Source: Esri forecasts for 2022 and 2027. U.S. Census Bureau 2010 decennial Census data converted by Esri into 2020 geography.

September 28, 2022

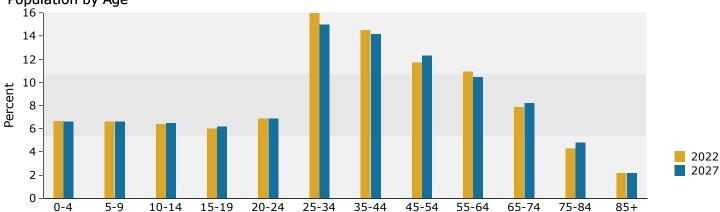


1002 4th Ave SE, Decatur, Alabama, 35601 2 1002 4th Ave SE, Decatur, Alabama, 35601 Ring Band: 0 - 1 mile radius Prepared by Esri Latitude: 34.59298 Longitude: -86.98251

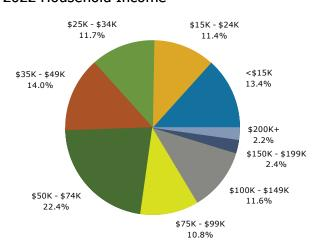




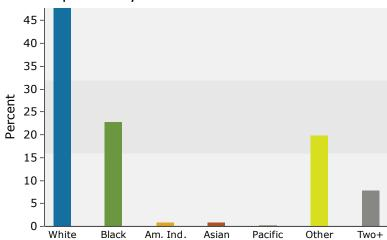
Population by Age



2022 Household Income



2022 Population by Race



2022 Percent Hispanic Origin:27.8%

Source: Esri forecasts for 2022 and 2027. U.S. Census Bureau 2010 decennial Census data converted by Esri into 2020 geography.

©2022 Esri Page 2 of 6



1002 4th Ave SE, Decatur, Alabama, 35601 2 1002 4th Ave SE, Decatur, Alabama, 35601 Ring Band: 1 - 3 mile radius

Latitude: 34.59298 Longitude: -86.98251

Prepared by Esri

Summary		Census 20		Census 2		2022		
Population		32,8	21	33,	312	33,270		33
Households		13,3	99	13,	841	13,924		14
Families		8,3	14		-	8,371		8
Average Household Size		2.	37	2	2.34	2.32		
Owner Occupied Housing Units		7,4	64		-	8,246		8
Renter Occupied Housing Units		5,9	36		-	5,678		į
Median Age		36	5.1		-	38.5		
Trends: 2022-2027 Annual Rate	е		Area			State		Nat
Population			0.09%			0.21%		0
Households			0.12%			0.28%		0
Families			0.06%			0.22%		0
Owner HHs			0.49%			0.47%		0
Median Household Income			3.19%			3.18%		3
						2022		
Households by Income				N	lumber	Percent	Number	Pe
<\$15,000					2,301	16.5%	2,033	1
\$15,000 - \$24,999					1,614	11.6%	1,384	
\$25,000 - \$34,999					1,753	12.6%	1,498	1
\$35,000 - \$49,999					1,770	12.7%	1,631	1
\$50,000 - \$74,999					2,566	18.4%	2,888	2
\$75,000 - \$99,999					1,605	11.5%	1,662	1
\$100,000 - \$149,999					1,402	10.1%	1,809	1
\$150,000 - \$199,999					456	3.3%	580	
\$200,000+					457	3.3%	523	
Median Household Income				\$4	45,030		\$52,694	
Average Household Income					66,296		\$75,850	
Per Capita Income					27,752		\$31,789	
		Cei	nsus 2010	,	,	2022	40-7-00	
Population by Age		Number	Percent	N	lumber	Percent	Number	Pe
0 - 4		2,327	7.1%		2,113	6.4%	2,109	
5 - 9		2,215	6.7%		2,102	6.3%	2,108	
10 - 14		2,070	6.3%		2,096	6.3%	2,082	
15 - 19		2,077	6.3%		1,991	6.0%	2,038	
20 - 24		2,311	7.0%		1,989	6.0%	2,051	
25 - 34		4,942	15.1%		4,633	13.9%	4,162	1
35 - 44		4,160	12.7%		4,548	13.7%	4,615	1
45 - 54		4,300	13.1%		3,705	11.1%	3,892	1
55 - 64		3,658	11.1%		3,981	12.0%	3,764	1
65 - 74		2,461	7.5%		3,345	10.1%	3,508	1
75 - 84		1,654	5.0%		1,945	5.8%	2,228	
85+		645	2.0%		822	2.5%	861	
	Cei	nsus 2010		sus 2020		2022		
Race and Ethnicity	Number	Percent	Number	Percent	Number		Number	Pe
White Alone	19,712	60.1%	17,012	51.1%	16,756		16,255	4
Black Alone	8,620	26.3%	8,968	26.9%	9,023		9,201	2
American Indian Alone	218	0.7%	295	0.9%	295		305	
Asian Alone	228	0.7%	227	0.7%	233		247	
Pacific Islander Alone	68	0.2%	39	0.1%	39		39	
Some Other Race Alone	3,261	9.9%	4,164	12.5%	4,214		4,437	1
							2,934	-
Two or More Races	714	2.2%	2,608	7.8%	2,710	8.1%	2,534	

Data Note: Income is expressed in current dollars.

Source: Esri forecasts for 2022 and 2027. U.S. Census Bureau 2010 decennial Census data converted by Esri into 2020 geography.

September 28, 2022

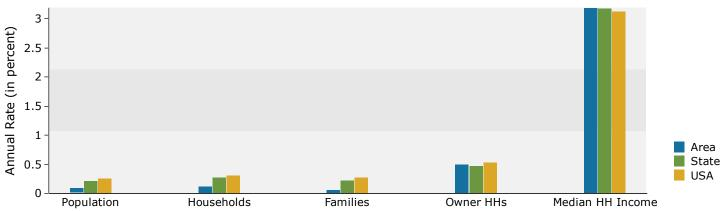
©2022 Esri Page 3 of 6



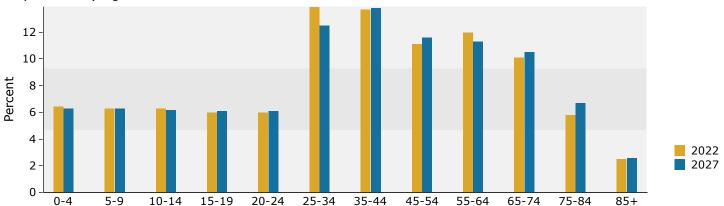
1002 4th Ave SE, Decatur, Alabama, 35601 2 1002 4th Ave SE, Decatur, Alabama, 35601 Ring Band: 1 - 3 mile radius Prepared by Esri Latitude: 34.59298

Longitude: -86.98251

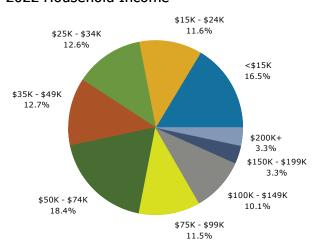




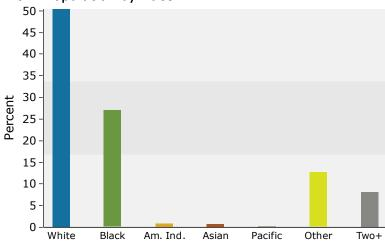
Population by Age



2022 Household Income



2022 Population by Race



2022 Percent Hispanic Origin:18.5%

Source: Esri forecasts for 2022 and 2027. U.S. Census Bureau 2010 decennial Census data converted by Esri into 2020 geography.

©2022 Esri Page 4 of 6



1002 4th Ave SE, Decatur, Alabama, 35601 2 1002 4th Ave SE, Decatur, Alabama, 35601 Ring Band: 3 - 5 mile radius

Latitude: 34.59298 Longitude: -86.98251

Prepared by Esri

		490	15,1	07	15,153		15
	5,	858	6,2	69	6,287		e
	4,	303		-	4,504		4
	2	2.47	2.	41	2.41		
	4,	346		-	4,740		4
	1,	513		-	1,547		
	3	39.7		-	41.7		
te		Area			State		Nat
		-0.04%			0.21%		0
		0.02%			0.28%		0
		-0.06%			0.22%		0
		0.29%			0.47%		0
		3.88%			3.18%		3
					2022		
			Nu	ımber	Percent	Number	Pe
				613	9.8%	531	
				545	8.7%	467	
						582	
				636	10.1%	606	
							1
							1
							2
							_
			\$6	6,764		\$80,748	
						\$102,446	
			\$3	7,270		\$42,686	
			Nu				P€
							1
		13.4%			12.4%		1
	2,338	16.1%		1,929	12.7%	1,780	1
	1,939	13.4%		2,194	14.5%	2,015	1
	1,188	8.2%		1,784	11.8%	1,865	1
	582	4.0%		846	5.6%	1,076	
	113	0.8%		218	1.4%	265	
Cei	nsus 2010	Cer	nsus 2020		2022		
Number	Percent	Number	Percent	Number	Percent	Number	Pe
11,409	78.7%	10,417	69.0%	10,313	68.1%	10,026	6
2,070	14.3%	2,682	17.8%			2,837	1
110	0.8%	79	0.5%			80	
212		221				245	
414	2.9%	665	4.4%	691		737	
272	1.9%	1,038	6.9%	1,092	7.2%	1,196	
	Cer Number 11,409 2,070 110 212 2	Consus 2010 Number Percent 11,409 78.7% 2,070 14.3% 110 0.8% 212 1.5% 2 0.0%	1,513 39.7 1	2.47	2.47	2.47	2.47

Data Note: Income is expressed in current dollars.

Source: Esri forecasts for 2022 and 2027. U.S. Census Bureau 2010 decennial Census data converted by Esri into 2020 geography.

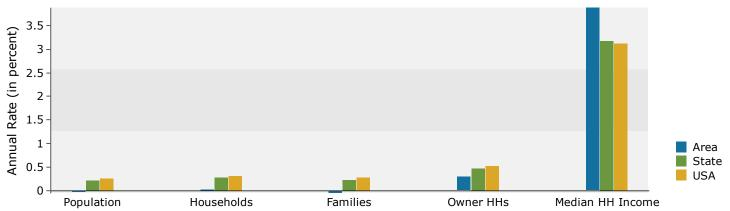
September 28, 2022



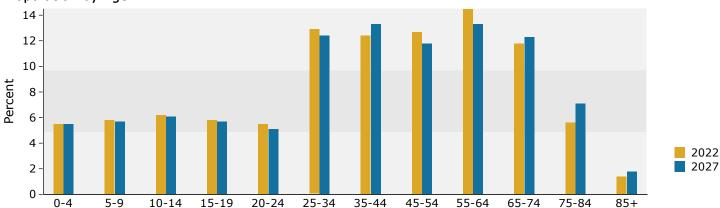
1002 4th Ave SE, Decatur, Alabama, 35601 2 1002 4th Ave SE, Decatur, Alabama, 35601 Ring Band: 3 - 5 mile radius

Prepared by Esri Latitude: 34.59298 Longitude: -86.98251

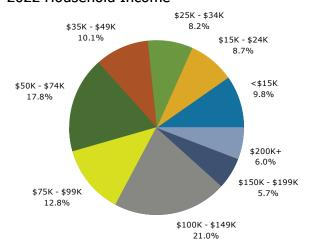




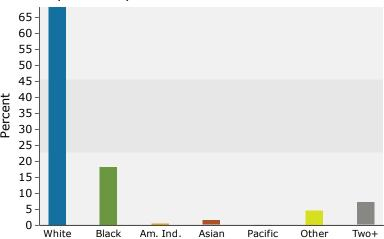
Population by Age



2022 Household Income



2022 Population by Race



2022 Percent Hispanic Origin:8.0%

Source: Esri forecasts for 2022 and 2027. U.S. Census Bureau 2010 decennial Census data converted by Esri into 2020 geography.

©2022 Esri

Page 6 of 6

ADVISOR BIO 1





PAULA PRESTWOOD

Salesperson

pprestwood@aol.com **Direct:** 256.227.1524

AL #000043492-0

PROFESSIONAL BACKGROUND

Paula Prestwood joined Gateway Commercial Brokerage in 1994. She lives in Decatur, Alabama.

Clients Include: Lowe's - Archer-Daniels Midland - McDonald's - Burger King - Russell Corporation - Dutch Quality House - Solutia - Clark Properties - Decatur Lamp Company - Holladay Antiques - Maaco

EDUCATION

University of Alabama in Huntsville (BS, Business Administration, Cognate: Marketing; Minor, Political Science)

MEMBERSHIPS

PRO Real Estate Academy - Pi Sigma Alpha (National Political Science Honor Society) - Habitat for Humanity Board