

225 Grant Street SE - Decatur, AL



300 Market St NE, Suite 3 | Decatur, AL 35601 | GATEWAYCOMMERCIAL.COM

WAREHOUSE FOR LEASE TABLE OF CONTENTS



CONTENTS

Executive Summary	3
Location Information	4
Property Information	7
Demographic Data	11
Traffic Data	19
Advisor Bio	22

CONFIDENTIALITY & DISCLAIMER

All materials and information received or derived from Gateway Commercial Brokerage, Inc. its directors, officers, agents, advisors, affiliates and/or any third party sources are provided without representation or warranty as to completeness, veracity, or accuracy, condition of the property, compliance or lack of compliance with applicable governmental requirements, developability or suitability, financial performance of the property, projected financial performance of the property for any party's intended use or any and all other matters.

Neither Gateway Commercial Brokerage, Inc. its directors, officers, agents, advisors, or affiliates makes any representation or warranty, express or implied, as to accuracy or completeness of the any materials or information provided, derived, or received. Materials and information from any source, whether written or verbal, that may be furnished for review are not a substitute for a party's active conduct of its own due diligence to determine these and other matters of significance to such party. Gateway Commercial Brokerage, Inc. will not investigate or verify any such matters or conduct due diligence for a party unless otherwise agreed in writing.

EACH PARTY SHALL CONDUCT ITS OWN INDEPENDENT INVESTIGATION AND DUE DILIGENCE.

Any party contemplating or under contract or in escrow for a transaction is urged to verify all information and to conduct their own inspections and investigations including through appropriate third party independent professionals selected by such party. All financial data should be verified by the party including by obtaining and reading applicable documents and reports and consulting appropriate independent professionals. Gateway Commercial Brokerage, Inc. makes no warranties and/or representations regarding the veracity, completeness, or relevance of any financial data or assumptions. Gateway Commercial Brokerage, Inc. does not serve as a financial advisor to any party regarding any proposed transaction. All data and assumptions regarding financial performance, including that used for financial modeling purposes, may differ from actual data or performance. Any estimates of market rents and/or projected rents that may be provided to a party do not necessarily mean that rents can be established at or increased to that level. Parties must evaluate any applicable contractual and governmental limitations as well as market conditions, vacancy factors and other issues in order to determine rents from or for the property.

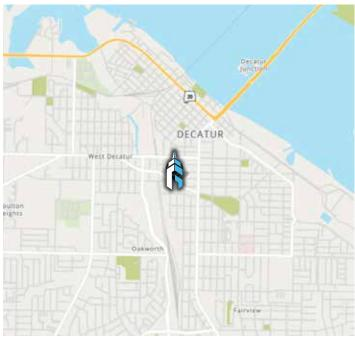
Legal questions should be discussed by the party with an attorney. Tax questions should be discussed by the party with a certified public accountant or tax attorney. Title questions should be discussed by the party with a title officer or attorney. Questions regarding the condition of the property and whether the property complies with applicable governmental requirements should be discussed by the party with appropriate engineers, architects, contractors, other consultants and governmental agencies. All properties and services are marketed by Gateway Commercial Brokerage, Inc. in compliance with all applicable fair housing and equal opportunity laws.

The information contained herein is derived from sources deemed reliable. Gateway Commercial Brokerage assumes no liability for errors or omissions. Offering is subject to change or be withdrawn without relice.

WAREHOUSE FOR LEASE EXECUTIVE SUMMARY







OFFERING SUMMARY	
Lease Price:	\$3,750 per month
Lease Type:	Gross
Size:	+/- 6,000 SF
Zoning:	B5
Best Use:	Warehouse
Market:	Decatur
Submarket:	Madison

PROPERTY OVERVIEW

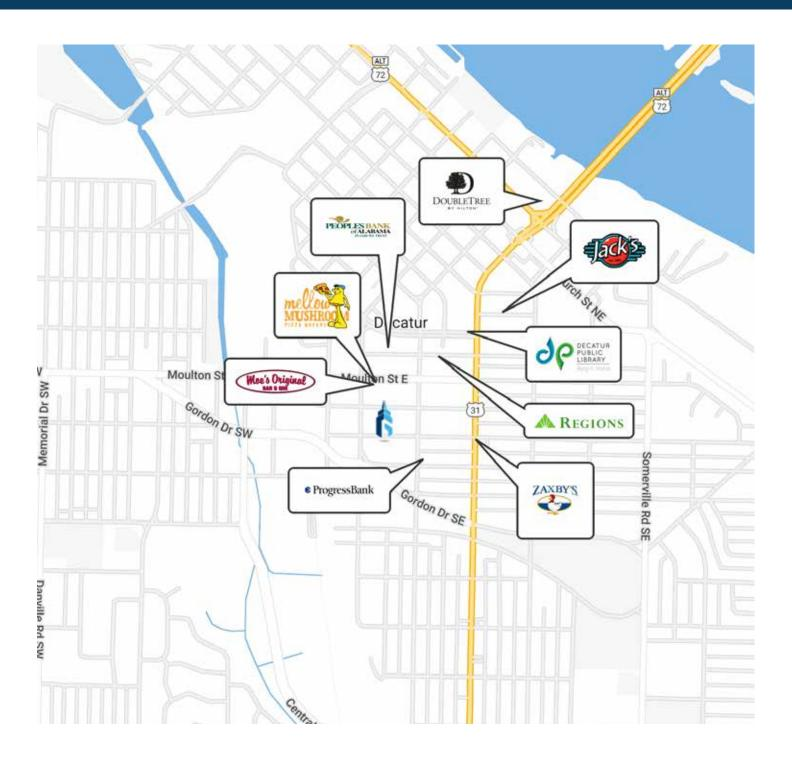
Presenting 6,000 SF of warehouse space located at 225 Grant Street in downtown Decatur. Site offers 200' of road frontage and all utilities. 225 Grant was built in 1998 and has an exterior finish of EIFS and metal panel with interior finishes of painted sheetrock and insulated metal and vinyl thermopane windows. The warehouse area has interior walls of insulated metal, exposed concrete flooring, and surface mounted fluorescent lighting. Warehouse is climate controlled with suspended gas. There is also a loading dock with an overhead roll-up door and no fire sprinkler system. Taxes and insurance are included in the gross lease price of \$3,750 per month.



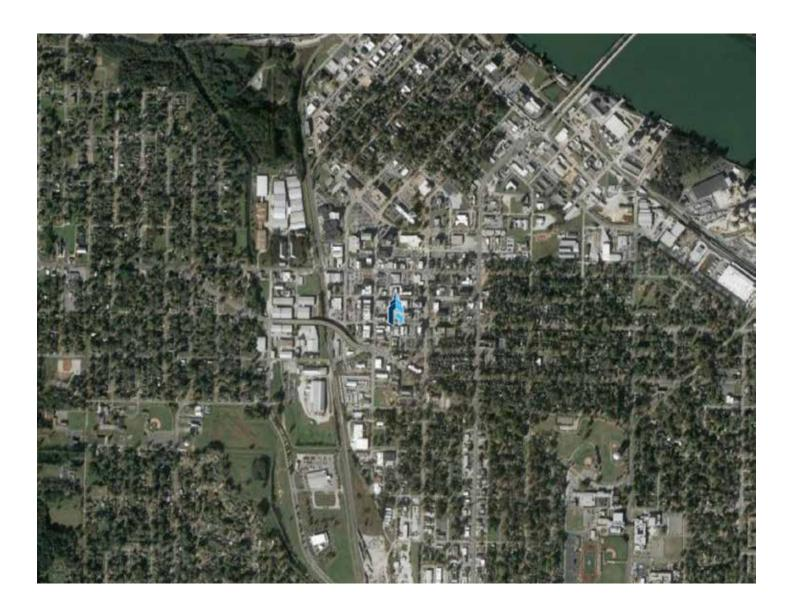
LOCATION INFORMATION

AERIAL MAP WITH BUSINESSES









LOCATION	DISTANCE
Decatur Morgan Hospital	+/- 1.3 miles
Huntsville International Airport	+/- 15 miles
Athens, AL	+/- 16 miles
Madison, AL	+/- 17 miles
Huntsville, AL	+/- 26 miles



PROPERTY INFORMATION

WAREHOUSE FOR LEASE WAREHOUSE PHOTOS













FLOOD ZONE DETERMINATION



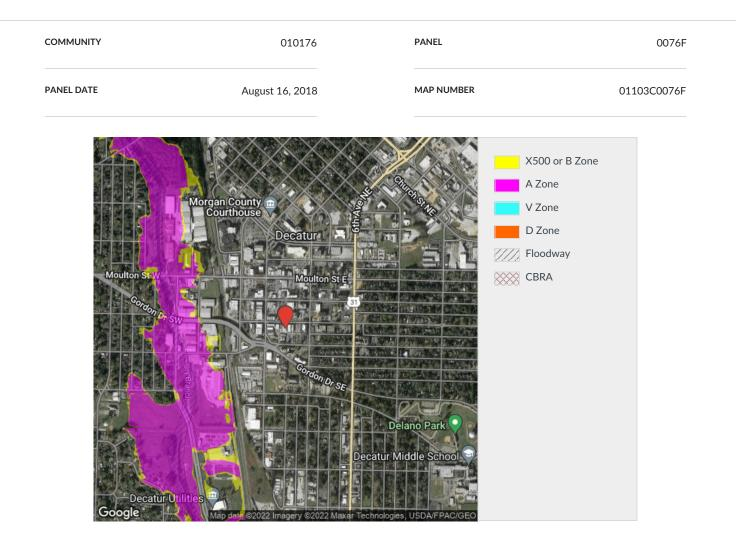
RiskMeter

225 GRANT ST SE DECATUR, AL 35601-2511

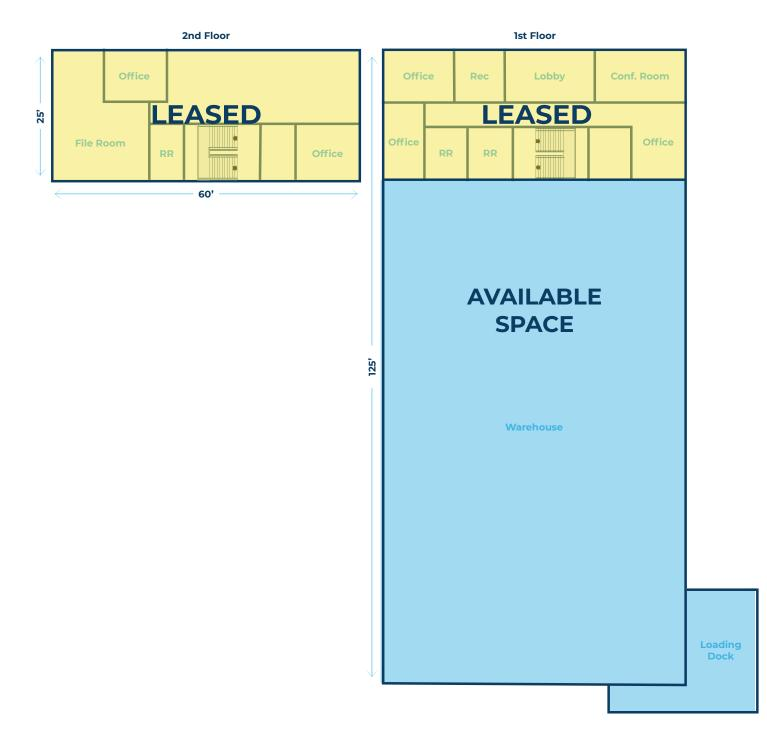
LOCATION ACCURACY: **Q** Excellent

Flood Zone Determination Report

Flood Zone Determination: **OUT**





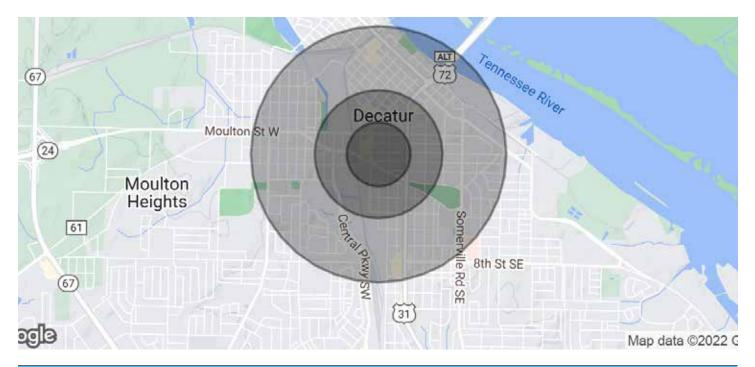


The information contained herein is derived from sources deemed reliable. Gateway Commercial Brokerage assumes no liability for errors or omissions Offering is subject to change or be withdrawn without notice.



DEMOGRAPHIC DATA

DEMOGRAPHICS MAP & OVERVIEW



POPULATION	0.25 MILES	0.5 MILES	1 MILE
Total Population	491	1,930	7,180
Average Age	37.2	37.8	36.8
Average Age (Male)	37.8	38.0	36.1
Average Age (Female)	36.4	37.9	38.0

HOUSEHOLDS & INCOME	0.25 MILES	0.5 MILES	1 MILE
Total Households	168	793	3,228
# of Persons per HH	2.9	2.4	2.2
Average HH Income	\$61,714	\$49,678	\$41,139
Average House Value	\$131,234	\$122,761	\$107,183
* Demographic data derived from 2020 ACS - US Census			



©2022 Esri

Demographic and Income Profile

225 Grant St SE, Decatur, Alabama, 35601 Ring Band: 0 - 1 mile radius Prepared by Esri

Latitude: 34.60152 Longitude: -86.98402

Summany		Census 20	10	Census 2	020	2022		2027
Summary Population		7,2			567	7,610		7,637
Households		2,9			024	3,039		3,053
Families		1,6		J,	-	1,657		1,660
Average Household Size			26		2.20	2.20		2.20
Owner Occupied Housing Units		1,5			-	1,731		1,786
Renter Occupied Housing Units		1,4			-	1,308		1,266
Median Age			5.3		-	37.4		38.0
Trends: 2022-2027 Annual Rat	te		Area			State		National
Population			0.07%			0.21%		0.25%
Households			0.09%			0.28%		0.31%
Families			0.04%			0.22%		0.28%
Owner HHs			0.63%			0.47%		0.53%
Median Household Income			3.39%			3.18%		3.12%
						2022		2027
Households by Income				Ν	lumber	Percent	Number	Percent
<\$15,000					493	16.2%	427	14.0%
\$15,000 - \$24,999					356	11.7%	280	9.2%
\$25,000 - \$34,999					403	13.3%	351	11.5%
\$35,000 - \$49,999					404	13.3%	388	12.7%
\$50,000 - \$74,999					644	21.2%	719	23.6%
\$75,000 - \$99,999					243	8.0%	266	8.7%
\$100,000 - \$149,999					307	10.1%	388	12.7%
\$150,000 - \$199,999					116	3.8%	153	5.0%
\$200,000+					72	2.4%	81	2.7%
Median Ususahald Income				¢.	42 041		¢E1 700	
Median Household Income Average Household Income					43,841 62,712		\$51,788 \$72,235	
Per Capita Income					24,896		\$28,632	
rei capita income		Cer	nsus 2010	ዋ	24,090	2022	\$20,0JZ	2027
Population by Age		Number	Percent	Ν	lumber	Percent	Number	Percent
0 - 4		489	6.7%		442	5.8%	445	5.8%
5 - 9		424	5.8%		432	5.7%	432	5.7%
10 - 14		418	5.7%		418	5.5%	422	5.5%
15 - 19		474	6.5%		402	5.3%	427	5.6%
20 - 24		566	7.8%		521	6.8%	514	6.7%
25 - 34		1,131	15.5%		1,313	17.3%	1,209	15.8%
35 - 44		1,051	14.4%		1,109	14.6%	1,143	15.0%
45 - 54		1,059	14.5%		934	12.3%	941	12.3%
55 - 64		819	11.2%		910	12.0%	867	11.4%
65 - 74		448	6.2%		655	8.6%	681	8.9%
75 - 84		266	3.7%		322	4.2%	395	5.2%
85+		137	1.9%		152	2.0%	160	2.1%
		nsus 2010		isus 2020		2022		2027
Race and Ethnicity	Number	Percent	Number	Percent	Number		Number	Percent
White Alone	4,011	55.1%	3,697	48.9%	3,664		3,520	46.1%
Black Alone	2,103	28.9%	1,973	26.1%	2,004		2,046	26.8%
American Indian Alone	55	0.8%	63	0.8%	65		69	0.9%
Asian Alone	32	0.4%	73	1.0%	75		79	1.0%
Pacific Islander Alone Some Other Race Alone	19 860	0.3%	10	0.1%	10		10	0.1% 17.4%
Two or More Races	860 201	11.8% 2.8%	1,232 518	16.3% 6.8%	1,254 538		1,330 583	7.6%
TWO OF MOLE RACES	201	2.070	210	0.0%	220	/.1%	202	7.0%
Hispanic Origin (Any Race)	1,227	16.9%	1,764	23.3%	1,788	23.5%	1,846	24.2%
Data Note: Income is expressed in current d					,		,	

Source: Esri forecasts for 2022 and 2027. U.S. Census Bureau 2010 decennial Census data converted by Esri into 2020 geography.

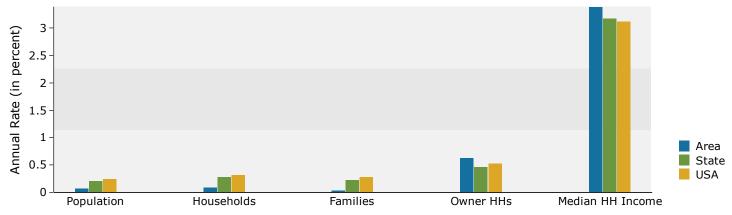


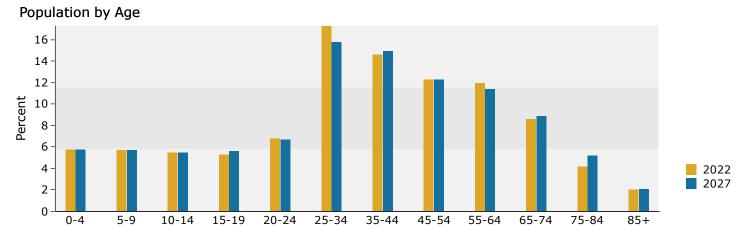
225 Grant St SE, Decatur, Alabama, 35601 Ring Band: 0 - 1 mile radius

Prepared by Esri

Latitude: 34.60152 Longitude: -86.98402

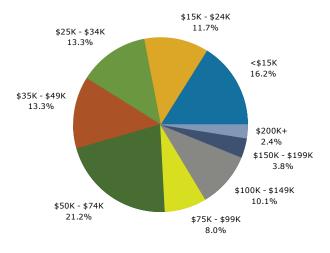
Trends 2022-2027



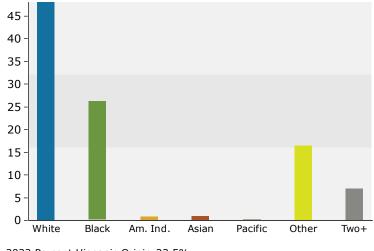


Percent

2022 Household Income



2022 Population by Race



2022 Percent Hispanic Origin:23.5%

Source: Esri forecasts for 2022 and 2027. U.S. Census Bureau 2010 decennial Census data converted by Esri into 2020 geography.

14



225 Grant St SE, Decatur, Alabama, 35601 Ring Band: 1 - 3 mile radius Prepared by Esri

Latitude: 34.60152 Longitude: -86.98402

Summary		Census 201		Census 2		202		2027
Population		28,25			,392	28,30		28,564
Households		10,91	.6	11,	,169	11,2	58	11,361
Families		7,14			-	7,1		7,213
Average Household Size		2.4		:	2.47	2.4		2.45
Owner Occupied Housing Units		6,65	56		-	7,30	56	7,548
Renter Occupied Housing Units		4,26	51		-	3,89	92	3,813
Median Age		35	.8		-	38	.3	39.5
Trends: 2022-2027 Annual Rate	I		Area			State		National
Population			0.14%			0.21%		0.25%
Households			0.18%			0.28%		0.31%
Families			0.12%			0.22%		0.28%
Owner HHs			0.49%			0.47%		0.53%
Median Household Income			2.23%			3.18%		3.12%
						2022		2027
Households by Income				Ν	lumber	Percent	Number	Percent
<\$15,000					1,558	13.8%	1,351	11.9%
\$15,000 - \$24,999					1,181	10.5%	1,004	8.8%
\$25,000 - \$34,999					1,305	11.6%	1,088	9.6%
\$35,000 - \$49,999					1,502	13.3%	1,322	11.6%
\$50,000 - \$74,999					2,271	20.2%	2,584	22.7%
\$75,000 - \$99,999					1,451	12.9%	1,513	13.3%
\$100,000 - \$149,999					1,207	10.7%	1,556	13.7%
\$150,000 - \$199,999					376	3.3%	480	4.2%
\$200,000+					407	3.6%	464	4.1%
+								
Median Household Income				\$	50,589		\$56,484	
Average Household Income					70,366		\$80,387	
Per Capita Income					27,958		\$32,008	
		Cen	sus 2010	Ŧ	_,,,,,,,,,,,,,,,,,,,,,,,,,,,,,,,,,,,,,,	2022	402/000	2027
Population by Age		Number	Percent	Ν	lumber	Percent	Number	Percent
0 - 4		2,039	7.2%		1,853	6.5%	1,845	6.5%
5 - 9		1,976	7.0%		1,845	6.5%	1,865	6.5%
10 - 14		1,862	6.6%		1,877	6.6%	1,878	6.6%
15 - 19		1,831	6.5%		1,779	6.3%	1,819	6.4%
20 - 24		1,884	6.7%		1,640	5.8%	1,717	6.0%
25 - 34		4,260	15.1%		3,818	13.5%	3,431	12.0%
35 - 44		3,565	12.6%		3,958	14.0%	3,954	12.0 %
45 - 54		3,673	13.0%		3,165	11.2%	3,410	11.9%
					3,315		3,410	11.9%
55 - 64		3,048	10.8%			11.7%		
65 - 74		2,115	7.5%		2,753	9.7%	2,905	10.2%
75 - 84		1,451	5.1%		1,644	5.8%	1,829	6.4%
85+	-	555	2.0%		718	2.5%	734	2.6%
		nsus 2010		1sus 2020		2022		2027
Race and Ethnicity	Number		Number	Percent	Number			Percent
White Alone	16,841	59.6%	14,140	49.8%	13,930		13,529	47.4%
Black Alone	7,082	25.1%	7,264	25.6%	7,300		7,442	26.1%
American Indian Alone	202	0.7%	272	1.0%	272		285	1.0%
Asian Alone	153	0.5%	138	0.5%	143		151	0.5%
Pacific Islander Alone	66	0.2%	38	0.1%	38		38	0.1%
Some Other Race Alone	3,254	11.5%	4,210	14.8%	4,264	15.0%	4,502	15.8%
Two or More Races	660	2.3%	2,330	8.2%	2,418	8.5%	2,618	9.2%
Hispanic Origin (Any Race) Data Note: Income is expressed in current dol	4,997	17.7%	6,095	21.5%	6,154	21.7%	6,396	22.4%

Data Note: Income is expressed in current dollars.

Source: Esri forecasts for 2022 and 2027. U.S. Census Bureau 2010 decennial Census data converted by Esri into 2020 geography.

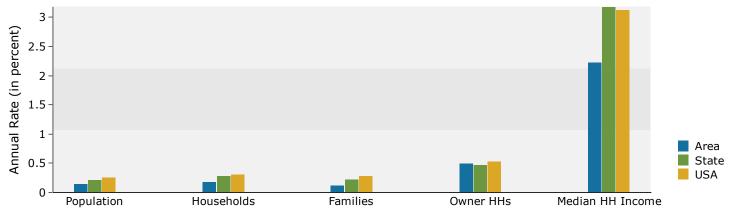


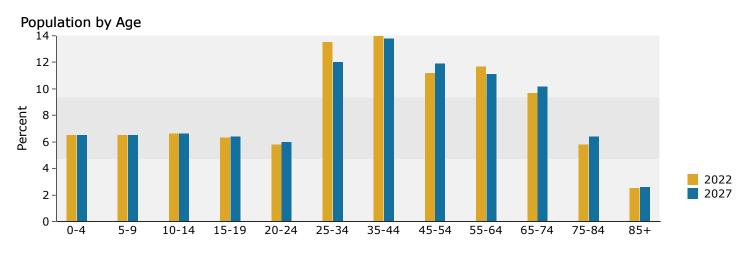
225 Grant St SE, Decatur, Alabama, 35601 Ring Band: 1 - 3 mile radius

Prepared by Esri

Latitude: 34.60152 Longitude: -86.98402

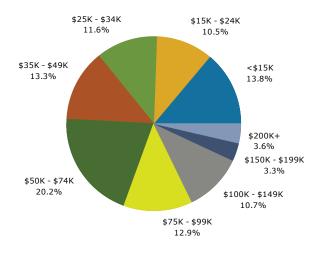
Trends 2022-2027



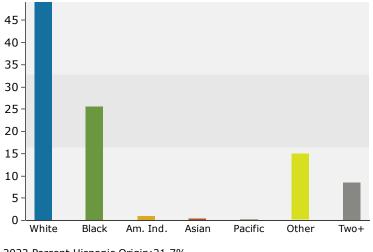


Percent

2022 Household Income



2022 Population by Race



2022 Percent Hispanic Origin:21.7%

Source: Esri forecasts for 2022 and 2027. U.S. Census Bureau 2010 decennial Census data converted by Esri into 2020 geography.

16



225 Grant St SE, Decatur, Alabama, 35601 Ring Band: 3 - 5 mile radius Prepared by Esri

Latitude: 34.60152 Longitude: -86.98402

Summary		Census 20		Census 2		2022		20
Population		19,2	78	20,	041	20,113		20,1
Households		8,0	50	8,	594	8,626		8,6
Families		5,4	86		-	5,717		5,
Average Household Size		2.	39	ź	2.32	2.32		2
Owner Occupied Housing Units		5,0	99		-	5,509		5,
Renter Occupied Housing Units		2,9	51		-	3,117		3,
Median Age		37	' .8		-	39.8		4
Frends: 2022-2027 Annual Rate			Area			State		Natio
Population			-0.01%			0.21%		0.2
Households			0.04%			0.28%		0.3
Families			-0.04%			0.22%		0.2
Owner HHs			0.35%			0.47%		0.5
Median Household Income			2.56%			3.18%		3.1
						2022		20
Households by Income				N	lumber	Percent	Number	Perc
<\$15,000					1,256	14.6%	1,121	13.
\$15,000 - \$24,999					950	11.0%	849	9.
\$25,000 - \$34,999					895	10.4%	938	10.
\$35,000 - \$49,999					889	10.3%	816	9.
\$50,000 - \$74,999					1,392	16.1%	1,094	12.
\$75,000 - \$99,999					994	11.5%	939	10.
\$100,000 - \$149,999					1,488	17.3%	1,965	22.
\$150,000 - \$199,999					371	4.3%	468	5.
\$200,000+					391	4.5%	450	5.
Median Household Income				\$	54,273		\$61,571	
Average Household Income					77,137		\$87,853	
Per Capita Income					33,141		\$37,852	
		Cer	nsus 2010			2022		20
Population by Age		Number	Percent	N	lumber	Percent	Number	Perc
0 - 4		1,300	6.7%		1,183	5.9%	1,191	5.
5 - 9		1,308	6.8%		1,228	6.1%	1,210	6.
10 - 14		1,285	6.7%		1,240	6.2%	1,213	6.
15 - 19		1,292	6.7%		1,155	5.7%	1,152	5.
20 - 24		1,270	6.6%		1,221	6.1%	1,152	5.
25 - 34		2,485	12.9%		2,749	13.7%	2,612	13.
35 - 44		2,518	13.1%		2,507	12.5%	2,663	13.
45 - 54		2,899	15.0%		2,430	12.1%	2,285	11.
55 - 64		2,428	12.6%		2,716	13.5%	2,500	12.
65 - 74		1,488	7.7%		2,228	11.1%	2,318	11.
75 - 84		807	4.2%		1,115	5.5%	1,406	7.
85+		199	1.0%		343	1.7%	402	2.
	Ce	nsus 2010	Cen	sus 2020		2022		20
Race and Ethnicity	Number	Percent	Number	Percent	Number	Percent	Number	Perc
White Alone	14,311	74.2%	12,940	64.6%	12,801	63.6%	12,435	61.
Black Alone	3,423	17.8%	4,300	21.5%	4,394	21.8%	4,529	22.
American Indian Alone	135	0.7%	109	0.5%	111	0.6%	110	0.
Asian Alone	277	1.4%	287	1.4%	295	1.5%	316	1.
Pacific Islander Alone	8	0.0%	8	0.0%	8	0.0%	8	0.
Some Other Race Alone	749	3.9%	1,030	5.1%	1,066	5.3%	1,133	5.
Two or More Races	374	1.9%	1,366	6.8%	1,437	7.1%	1,572	7.
			,		,	-	, -	-
		6.6%	1,718	8.6%	1,770	8.8%	1,839	9.

Source: Esri forecasts for 2022 and 2027. U.S. Census Bureau 2010 decennial Census data converted by Esri into 2020 geography.

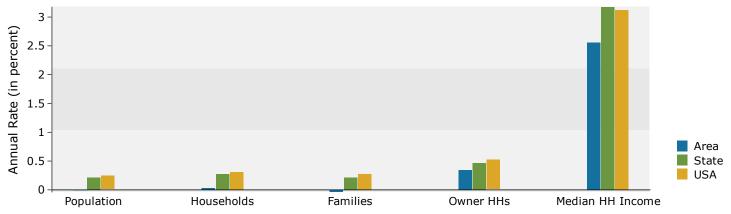


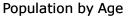
225 Grant St SE, Decatur, Alabama, 35601 Ring Band: 3 - 5 mile radius

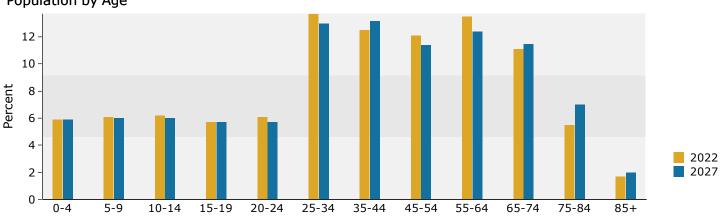
Prepared by Esri

Latitude: 34.60152 Longitude: -86.98402

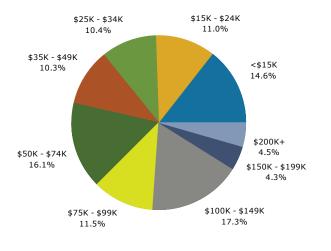
Trends 2022-2027



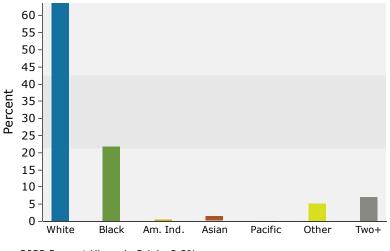




2022 Household Income



2022 Population by Race



2022 Percent Hispanic Origin:8.8%

Source: Esri forecasts for 2022 and 2027. U.S. Census Bureau 2010 decennial Census data converted by Esri into 2020 geography.

18



TRAFFIC DATA

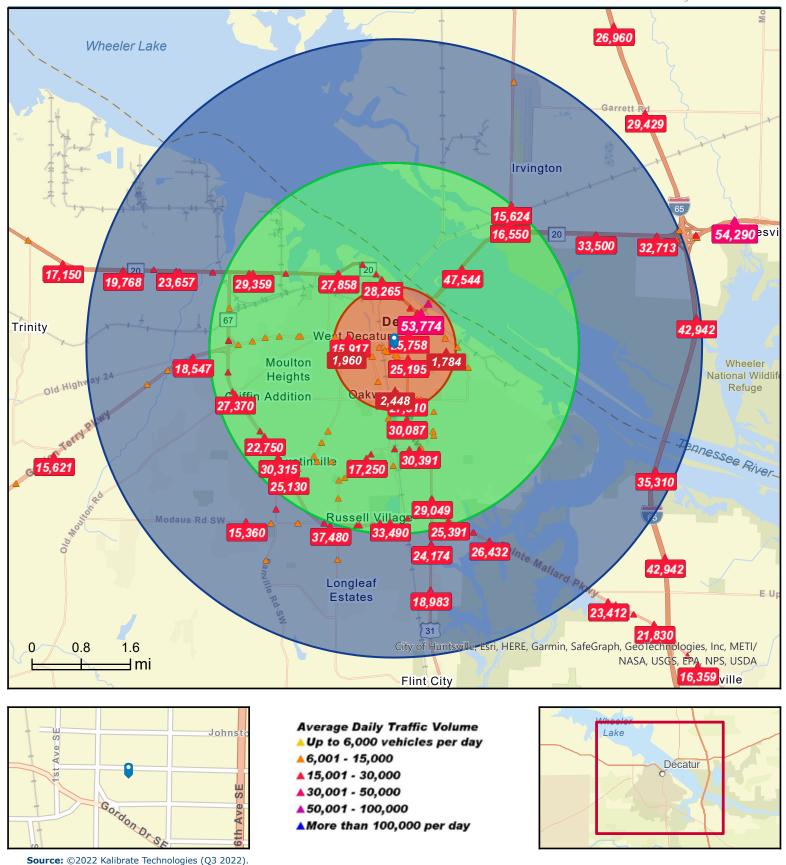


Traffic Count Map

225 Grant St SE, Decatur, Alabama, 35601 Ring Bands: 0-1, 1-3, 3-5 mile radii

Prepared by Esri

Latitude: 34.60152 Longitude: -86.98402





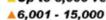
Traffic Count Map - Close Up

225 Grant St SE, Decatur, Alabama, 35601 Ring Bands: 0-1, 1-3, 3-5 mile radii

Prepared by Esri

Latitude: 34.60152 Longitude: -86.98402





- A 15,001 30,000
- A 30,001 50,000

Sп

Ave

6th

- ▲ 50,001 100,000
- ▲More than 100,000 per day



Gordon Dr. Sk

Source: ©2022 Kalibrate Technologies (Q3 2022).



ADVISOR BIO





MICHAEL NANCE

Salesperson

michael@gatewaycommercial.net Direct: 256.214.0531 | Office: 256.355.0721

PROFESSIONAL BACKGROUND

Michael Nance joined Gateway Commercial Brokerage in 2005. He lives in Decatur, Alabama. His experience includes sales and leasing of commercial properties, and sale of raw land.

Michael currently serves as Property Manager for multiple properties such as 2nd & Grant, Longview Plaza, and Westmead Office Complex.





300 Market St NE, Suite 3 | Decatur, AL 35601 | GATEWAYCOMMERCIAL.COM